# Parks, Trails, and Open Space in the Diridon Station Area Plan

As part of the process to amend the Diridon Station Area Plan (DSAP), the City is studying changes to the policies, strategies, and diagrams related to public parks, open space, plazas, and trails.

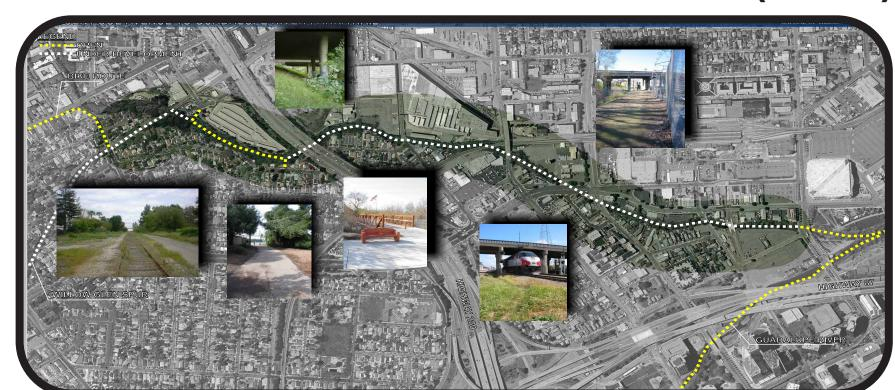
Staff's recommendations will draw upon these adopted plans and ongoing projects, as well as previous and ongoing community engagement.

#### **DIRIDON STATION AREA PLAN (2014)**



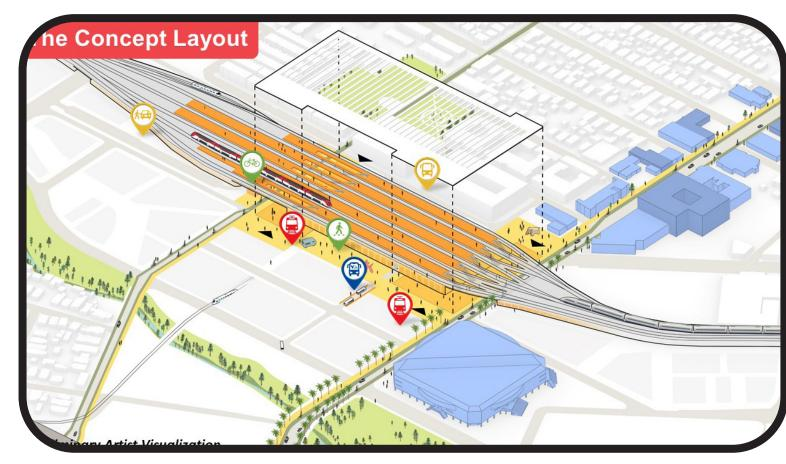
Figure 2-3-1: Landscaping and Open Space Strategy; Page 2-38; Diridon Station Area Plan - Final Plan Report

### **LOS GATOS CREEK MASTER PLAN (2008)**



Los Gatos Creek Trail Alignment - Reach 5; PRNS Presentation Graphic

## DIRIDON INTEGRATED STATION CONCEPT PLAN (ONGOING)



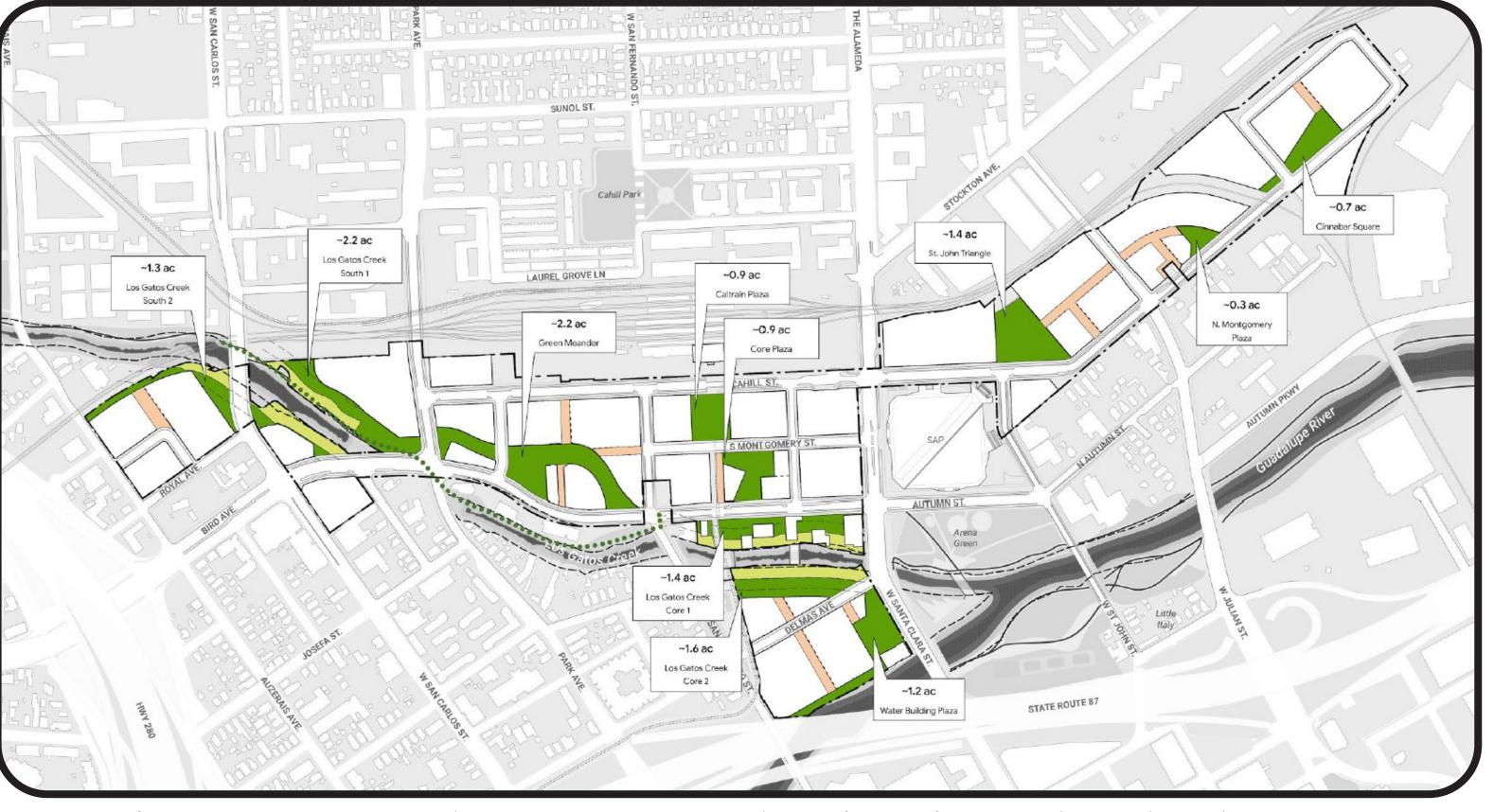
Staff-recommended concept layout - November 2019

### **COMMUNITY INPUT**



Example of Park Planning Community Engagment Meeting

### GOOGLE'S PROPOSED DEVELOPMENT PROJECT (CITY REVIEW ONGOING)



Conceptual Open Space Diagram in the Downtown West Mixed-Use Plan application submitted October 10, 2019





